



#### NOTICE OF MEETING

City Council Meeting Tuesday, July 16, 2024 7:00 P.M. City of Lake Elmo | 3880 Laverne Avenue North <u>AGENDA</u>

- A. Call to Order/Pledge of Allegiance
- B. Approval of Agenda
- C. Approval of Minutes
  - 1. June 4, 2024
- D. Public Comments/Inquiries
- E. Presentations
- F. Consent Agenda
  - 2. Approve Payment of Disbursements
  - 3. Adopt Resolution Appointing Election Judges Resolution 2024-082
  - 4. Approve Pay Request No. 1 for the 30th Street North Gap Segment Improvements
  - 5. Approve Pay Request No. 2 for the 2024 Street and Utility Improvements
  - 6. Approve Fire Department Equipment and Project Fund Resolution 2024-084
  - 7. Approve CDBG Cooperative Agreement with Washington County
  - 8. Accept Donation from Mark & Tina Wiens Resolution 2024-083

#### G. Regular Agenda

- 9. 2024A Bond Sale Resolution 2024-084
- H. Council Reports
- I. Staff Reports
  - 10. 2nd Quarter 2024 Dashboards and Financial Statements
- J. Adjourn

Full meeting packets and meeting minutes can be accessed here: Agendas and Minutes



Please join us for an informational session with the Minnesota Pollution Control Agency, Minnesota Dept. of Health, and the City of Lake Elmo, regarding PFAS, safe drinking water, and private wells.

## PUBLIC MEETING

THURSDAY, JULY 25 6:00 PM OAK-LAND MIDDLE SCHOOL 820 MANNING AVE N.

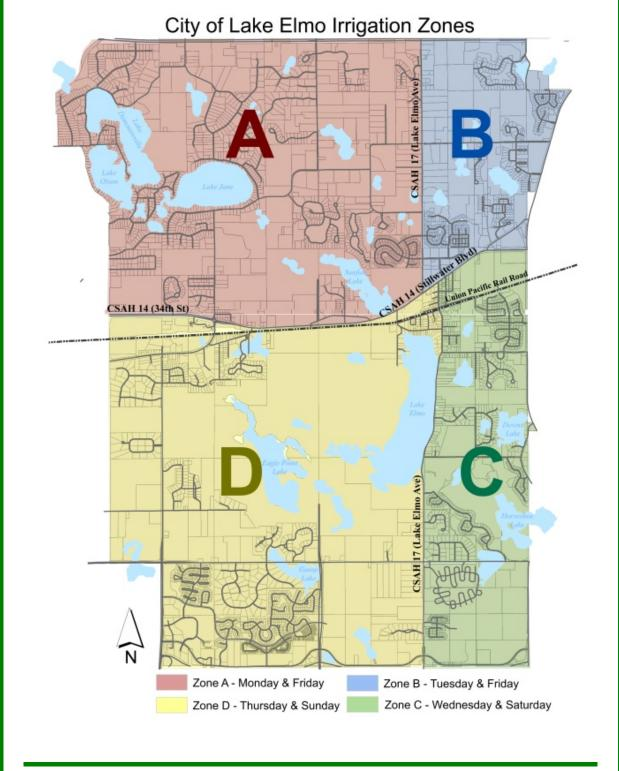
### **IRRIGATION REMINDERS**

As we head into the irrigation season, please remember the city ordinance allows properties connected to the city water system to irrigate 2 days per week (according to the city irrigation zone map). Irrigation is restricted from the hours of 5am-5pm. Hand watering is allowed at any time and new sod waivers are available if needed.

You can further reduce your water usage by using a smart irrigation controller device. For more information on how to obtain a smart controller or more information on watering restrictions, please visit the city website. <u>Irrigation</u>.

Irrigation enforcement has begun.

Thank you for doing your part to insure we all have sufficient drinking water and fire protection!





# HUDSON BLVD CONSTRUCTION

A portion of Hudson Boulevard (east of Eagle Point Boulevard) will be reduced to one total lane of traffic starting early the week of July 8, 2024. The work is being done to improve this section of Hudson Boulevard and install a bituminous trail as a part of the Amira development adjacent to the site which is under construction. Please refer to the map above.

Traffic will remain open in both directions but will be controlled by a portable traffic signal system. The signal system will operate 24 hours a day and will alternate traffic moving east or west on a timer. The work is expected to last 45-days (weather dependent). It is recommended you consider alternative routes to avoid potential delays associated with this work if you are able.

## Private Wells and PFAS



If you have questions about your private well water quality, please reach out to the MPCA.

You can request your well be tested here: <u>https://webapp.pca.state.mn.us/gw-sampling-req/</u>

- PFAS well sampling FAQs: <u>PFAS Well Sampling Frequently Asked Questions</u> (state.mn.us)
- Water filtration FAQs: <u>PFAS Water Filtration Frequently Asked Questions</u> (state.mn.us)
- MDH website about PFAS filtration <u>PFAS and Home Treatment of Water MN</u> <u>Dept. of Health (state.mn.us)</u>
- Private well sampling interactive map: <u>Private Well Sampling in the East Metro Area</u> (arcgis.com)
- If you have questions about private well testing in the East Metro, call 651-757-2903, or email

east\_metro\_pfas\_private\_well\_sampling\_inquiries.mpca@state.mn.us

- Information about PFAS from the department of health can be found <u>Per- and</u> <u>Polyfluoroalkyl Substances (PFAS) - MN Dept. of Health (state.mn.us)</u>
- MPCA blueprint for Minnesota and PFAS. <u>Minnesota's PFAS Blueprint | Minnesota</u> <u>Pollution Control Agency (state.mn.us)</u>
- Good information to reduce your exposure to PFAS can be found Reducing Exposures: <u>Per- and Polyfluoroalkyl substances (PFAS)-MN Dept. of Health</u> and <u>PFAS - SixClasses.org</u>

Please visit the City of Lake Elmo's water resources webpage to learn more at <u>lakeelmo.gov/residents/index.php</u>

If you know someone who has concerns about their water, please forward this newsletter to them and encourage them to sign up for the FRESH <u>HERE</u>



## LAKE ELMO FARMER'S MARKET

Market runs 9am to 1 pm on Saturdays.

- Market will be open rain or shine unless inclement weather of high winds or lighting.
- Staff will be present on all Market days at 7:30 to 1pm. Any concerns or questions please seek staff out. We will be in center of Market.
- We will be selling our Lake Elmo Farmer's Market Cook Book that has Hand written recipes from vendors and visitors.

We would like to thank the community for your support of the first ten years of our Market. As a reminder the Market is an entirely volunteer 501 C3 organization and we are presently seeking a Facebook/media board member to keep communications ongoing.

We are also looking for additional volunteers, to ensure the continual success of the Market well into the future. Thank you for your consideration.

For the Market to continue into the future we need volunteers.

Please give us a call at 651-261-4493.

Business and Community Working Together/ Lake Elmo Farmer's Market is a 501c3




# NIGHT ON THE FARM

## FUNDRAISER JULY 18TH at 4-7PM

Sign up for small group tours of the farm to learn about our programs, environmental practices, and impact. Refreshments will be provided. Our goal is to raise \$10,000 to support our fresh produce and education programs.



Register Now! Scan the QR code to register for the event!



ROAD

## DEPARTMENT OF TRANSPORTATION

## Metro - I-94 Oakdale to St. Croix: 2022-2024 construction

**Traffic impacts** I-94 Oakdale to Lakeland project area map: <u>View full-size map</u> All traffic impacts are tentative and weather-dependent.

#### Current

#### Lane closures

Through October

• I-94 is reduced to two lanes in both directions between Century Ave. and Woodbury Dr.

#### **Ramp closures**

Through October

- The ramp from Tamarack Rd. to SB I-494 is closed
  - Detour: Tamarack Rd., Weir Dr., Valley Creek Rd. and SB I-494 (PNG)
- The ramp from NB I-494 to Tamarack Rd. is closed
  - Detour: <u>Valley Creek Rd., Bielenberg Dr. and Tamarack Rd. (PNG)</u>
- The ramp from 10th St. N. to NB I-694 is closed
  - Detour: <u>10th St. N., Inwood Ave. N., Stillwater Blvd., Ideal Ave. N., 34th St. N.</u> and NB I-694 (PNG)
- The ramp from Century Ave. to EB I-94 is closed
  - Detour: <u>Century Ave., Hudson Rd., McKnight Rd., Burns Ave. and EB I-94</u> (PNG)

• Through October

- The ramp from Tamarack Rd. to SB I-494 is closed
  - Detour: Tamarack Rd., Weir Dr., Valley Creek Rd. and SB I-494 (PNG)
- The ramp from NB I-494 to Tamarack Rd. is closed
  - Detour: Valley Creek Rd., Bielenberg Dr. and Tamarack Rd. (PNG)
- The ramp from 10th St. N. to NB I-694 is closed
  - Detour: <u>10th St. N., Inwood Ave. N., Stillwater Blvd., Ideal Ave. N., 34th St. N.</u> and NB I-694 (PNG)
- The ramp from Century Ave. to EB I-94 is closed
  - Detour: <u>Century Ave., Hudson Rd., McKnight Rd., Burns Ave. and EB I-94</u> (PNG)

### Traffic stops

Thu, June 27 through mid-August; 7 a.m. to 7 p.m. daily, Monday through Saturday

• Hudson Rd. S. traffic will be stopped intermittently for 5-10 minutes at a time between Manning Ave./Hwy 95 South and St. Croix Trail

### Upcoming

Information about upcoming traffic impacts will be posted as details become available. Lane closures

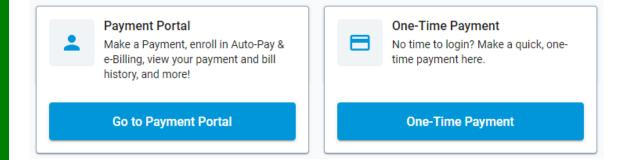
7 p.m. Mon, July 8 through 5 a.m. Tue, July 9

• WB I-94 is reduced to one lane between Woodbury Dr. and Century Ave.

### More about this project

We will be resurfacing the pavement and making other improvements to I-94 between Hwy 120/Century Ave. and the St. Croix River through fall 2024. The work will improve safety, traffic flow and ride smoothness.

For more information, including construction schedule and upcoming traffic impacts, visit the <u>I-94 Oakdale to St. Croix project webpage</u>. If you have questions, please <u>contact the project team</u>.



### Attention – NEW Utility Billing Payment Portal

We have moved to an intuitive new Utility Billing Portal called Paya. Grab your City of Lake Elmo utility account number and proceed to Paya at the link below to register, manage your account, set up autopay, or make payments. <u>https://lakeelmo.payacp.com/home</u>

If you need assistance, reach out to us at <u>RNess@LakeElmo.org</u> or call 651-747-3906.

**Note:** The former platform, PSN, will be deactivated prior to the next bills in July 2024. Make the change now to avoid late payments and penalties.



### Tablyn and Pebble Park Courts are Finished!!!

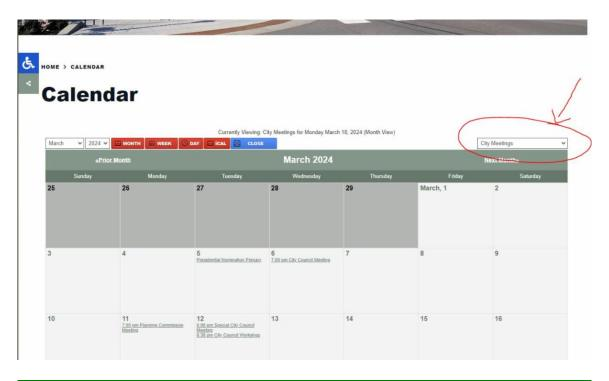
The reconstruction of two separate playing surfaces are finally complete and available for use. The city has added 4 pickle ball and 1 tennis court at our Tablyn Park location and added up to 6 potential pickle ball courts and 1 tennis court at Pebble Park. Courts can be reserved for daily use up to 3 hours, please refer to the City's web site for more information.

\*Looking to make a donation or have a suggestion for a better park experience? Please contact the PW department or fill out a request form on the City's Park web page.\*

City park reservations are now listed on our website

Please visit <u>www.lakeelmo.org</u>. City Parks that hold rentals for amenities may be found on the home page of the website. Once on the home page, click on VIEW ALL EVENTS above the calendar. City Meetings is the default calendar listed. Toggle between parks with the drop down box on the top right corner of the calendar. Please see screenshot below for details.

Lake Elmo Park Reserve is a County Park. Please contact the county at 651.430.8370 for reservation information.





## Garden Tour July 20 | 9-4 | 7 gardens Oakdale, Lake Elmo, Stillwater, White Bear Lake Tix: \$15 in advance, \$20 that day order: z.umn.edu/WCMGTour

more info at: washingtoncountymg.org

The Sally Manzara Interpretive Nature Center is open every day Visit <u>https://sminc-lake-elmo.org/</u> for details.



The Sally Manzara Interpretive Nature Center in Lake Elmo's Sunfish Lake Park is operated by a non-profit organization for the benefit of the entire community. We offer programs and events for people of all ages and have "adopted" the Park in the City's program. This work is all funded by donations. Thank you for your support!

July is really busy! Here are some things happening at the SMINC:

 Our next buckthorn removal day is coming up on Saturday, July 13<sup>th</sup>! Work starts at 9:30 and goes till noon. We have loppers and gloves, bring your energy. Free fresh air and exercise. The first phase of the Restoration of Sunfish Lake Park project has done the initial clearing of 40 acres of buckthorn, replanted oaks, and native grasses, and forbs. For more details <u>https://sminc-lakeelmo.org/buckthorn/</u>



 The SMINC's good friend, Angie Hong, has a book coming out on July 9<sup>th</sup>. One of her first book events will be at Sunfish Lake Park on July 13<sup>th</sup> (busy day!) at 10 a.m. It'll start with a guided hike, followed by a Q & A and book signing. To register, visit: <u>https://www.eventbrite.com/e/908406477227?aff=oddtdtcreator</u>



 Thursday, July 18 at 7 p.m. dragonfly expert Jeff Fischer will be here to talk about dragon and damselflies. He'll have tips for beginners for identifying these beautiful creatures!

 Summer is here! We had our first summer camp this week, a Little Explorers camp for pre-K kiddos and their families. Our first Wonder Wednesday camp, "Earth's

Elementals," is coming up on June 26, from 9 a.m. to 2. We've got lots of other options for camps, from single-day camps to 4-day camps, for age ranges from pre-K to 10 year olds. Check out our summer camp offerings here: https://www.eventbrite.com/cc/sminc-summer-camps-3007279?utm-campaign=social&utm-content=creatorshare&utm-medium=discovery&utm-term=odclsxcollection&utm-source=cp&aff=escb

## Sally Manzara Interpretive Nature Center



Sally Manzara Interpretive Nature Center is located next to Sunfish Lake Park in Lake Elmo, Minnesota. The park offers 284 acres of natural area and over 8 miles of tails through forest, wetlands, and prairie.

#### GET YOUR KIDS OUTDOORS EXPLORING NATURE THIS SUMMER!

#### Little Explorers

Mondays from 9:30am-11:00am (Newborns to 5-year-olds) Where families can come together and give the little ones their first experiences in nature. The first hour is structured activity based on the day's theme. The last 30 minutes we encourage open play, to give families an opportunity to explore on their own. Adults must stay with their children at all times.

Camp Out – June 10 Flower Power – June 24 Into the Woods – July 1 Pollinators – July 15 Bird Mania – July 29 Bugs! – August 12

#### Sunfish Explorers

Monday - Thursday from 9am-12 noon

Our four-day camps will encourage and educate the youth of tomorrow about the beauty and importance of a healthy outdoors. Activities include hikes, crafts, games and of course a little education about the outdoors!

Outdoor Adventures - June 17-20 Bees & Butterflies – July 8-11 Birds! - July 22-25 Bugs! – August 5-8 Nature's Kaleidoscope– Aug. 19-22

#### Wonder Wednesdays

Wednesdays from 9am-2pm Our one-day, fun-filled, Wonder Wednesdays let kids explore the beautiful outdoor setting and learn about their surrounding environment. It is run by experienced instructors and the days include interpretive education, games, crafts to bring home, free play and hikes.

Earth Elements – June 26 Nature Appreciation – July 17 Nature Theater & Puppetry– Aug. 1 Prairie Explorers – August 14

Camp information and registration: https://sminc-lake-elmo.org/summer-camp-registration/ For more information email camps@sminc-lake-elmo.org



SALL'S TRANSPORT

Sally Manzara Interpretive Nature Center is operated by Friends of Lake Elmo's Sunfish Lake Park, a 501(c)(3) nonprofit.





Do you love fresh, organic veggies? Do you want to support your local food system? <u>Cimarron Community Farm</u>'s 2024 Summer CSA program is open now and a perfect way for your family to eat fresh

all season long!

- 16 weeks of fresh, local, organic produce (mid-June to September)
- \$530 for a summer share with flexible payment options
- On-farm pick-up, Wednesdays 4pm-7pm

- A typical box may include fresh herbs, tomatoes, zucchini,

carrots, broccoli, lettuce, kale, eggplant, onions, and more

Sign up now to access the best produce in town! <u>cimarroncommunityfarm.com</u> | <u>cimarroncommunityfarmMN@gmail.com</u> | 952-607-0157

## STORMWATER PONDS FUNCTION & MAINTENANCE REQUIREMENTS

#### What are Stormwater Ponds?

Is there a pond in your HOA community? Chances are it was built to help manage stormwater instead of being naturally occurring. Stormwater ponds are large constructed basins designed collect, store, and treat large amounts of stormwater runoff. They help to reduce downstream flooding and remove pollutants by capturing and slowly releasing water. There are two types: wet and dry.

#### Function of Wet Ponds

Wet ponds have a permanent pool of water and are typically surrounded by vegetative buffers to help collect pollutants. There is often a visible outflow structure in the pond, called a riser. In most wet ponds:

- Runoff flows into the pond through an inlet.
- A smaller pool, called a forebay, slows the runoff and lets sediment and other pollutants to settle to the bottom.
- Water then flows to a second pool, the primary pool, for additional settling.
- If the water level exceeds the outlet elevation, like after heavy rainfall, the outlet structure slowly releases it.
- During extreme rain events, water may flow over the highest part of the pond, called the emergency spillway or overflow.



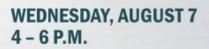


#### Function of Dry Ponds

Dry ponds are a large grassy basin, sometimes with rock, other vegetation, and an outflow structure that are dry except for after storms. In most dry ponds:

- Runoff flows into the pond.
- The basin slows the incoming water and allows sediment and other pollutants to settle out.
- The water infiltrates into the ground to replenish groundwater or is released slowly through an underdrain or outlet structure to nearby waterways within a few days.





### ENVIRONMENTAL CENTER WOODBURY

### **DONATIONS NEEDED!**

Washington County is collecting gently used school supplies for a school supply swap in August. Donate gently used items at the Environmental Center, Washington County Libraries, and Public Health & Environment office locations through August 2.



Scan to find a donation site! WashCoRecycles.com/Reuse

#### **ACCEPTED ITEMS**

Donations should be gently used items that students would normally discard at the end of the school year.

Scissors

• Erasers

Glue sticks

Pencil cases

Watercolor paints

- Pencils/pens/markers/crayons
- Notebooks
- Lined or graphing paper
- · Calculators (working)
- Rulers/protractors/compasses

- Pencil sharpeners
  - Backpacks (working zippers, no rips/tears/stains)
  - 3-ring binders (1-inch only)
  - Pocket folders

WashCoRecycles.com/Reuse 651-275-7475





City of Lake Elmo | 3880 Laverne Avenue North | Lake Elmo, MN 55042 US

Unsubscribe | Update Profile | Constant Contact Data Notice



Try email marketing for free today!